Winter 2005-2006 Climate Forecast



Kyle Dittmer

Hydrologist-Meteorologist
December 8th, 2005

CBFWA-MAG Meeting, Portland

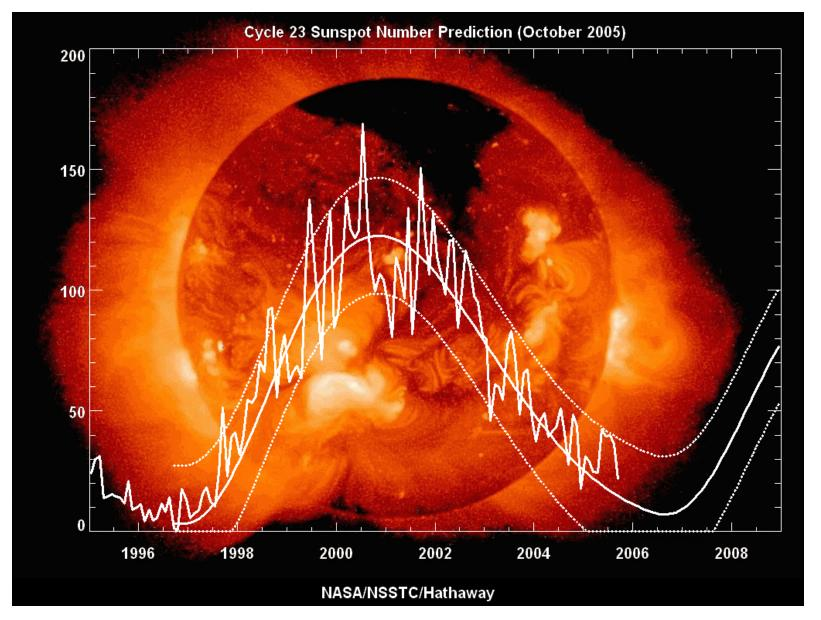
Columbia River Inter-Tribal Fish Commission, Portland, Oregon

Introduction

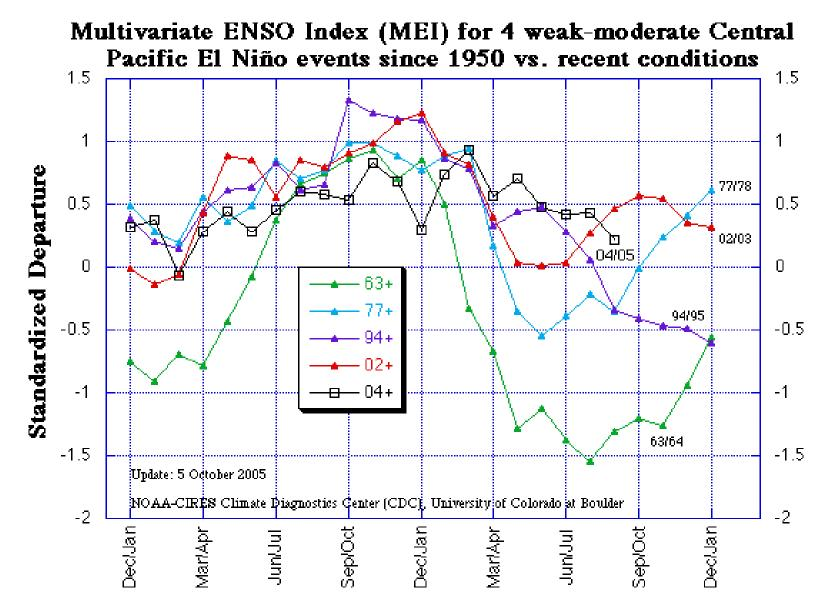


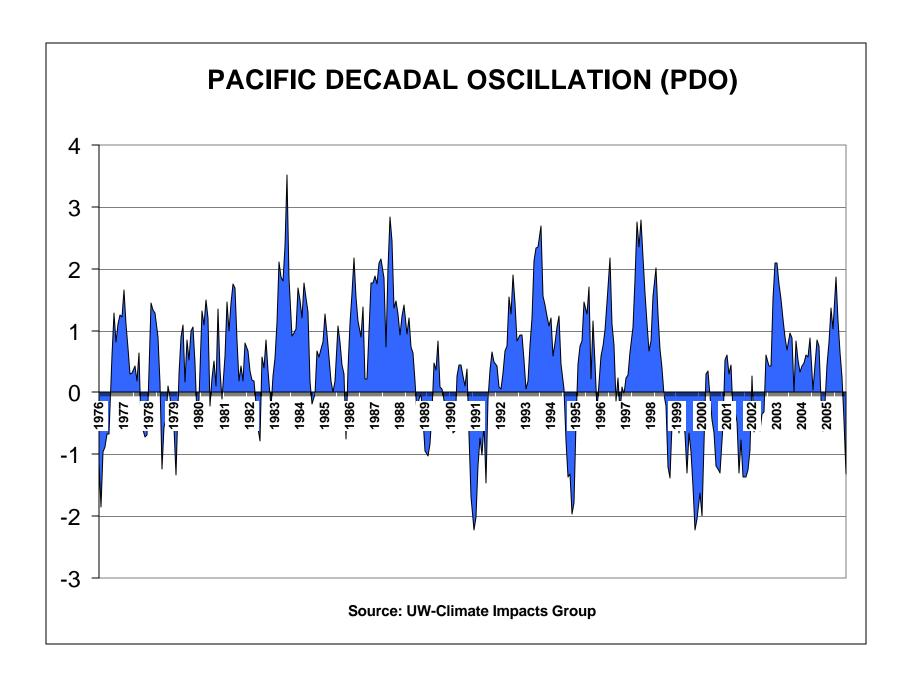
- Forecast uses the Tribal approach-- holistic.
- Big-picture: Solar-Forcing (e.g., sunspot cycles) does influence our global weather patterns.
 In memoriam: Dr. Landscheidt, 1922 2004.
- Track ENSO with the Multi-variable ENSO Index.
- Sea-Surface Temperature Departure Forecasts.
- Hydro-Climate approach: analog years give a 2006 water year volume forecast (Multi-variable ENSO Index vs. historic runoff-Columbia at The Dalles).

SUNSPOT COUNTS SUGGEST "NEAR NORMAL" WINTER WEATHER



http://science.msfc.nasa.gov/ssl/pad/solar/images/ssn_predict_l.gif



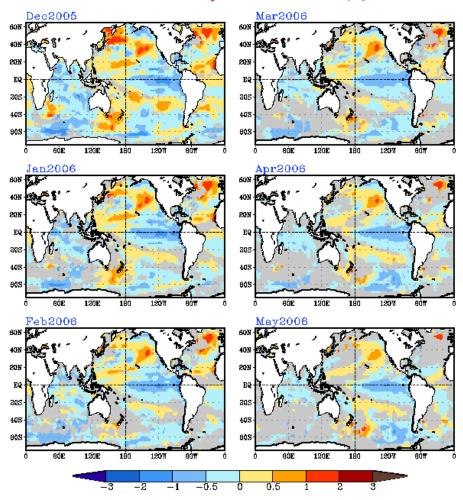


SEA SURFACE TEMPERATURE DEPARTURE FORECAST: NEAR NORMAL



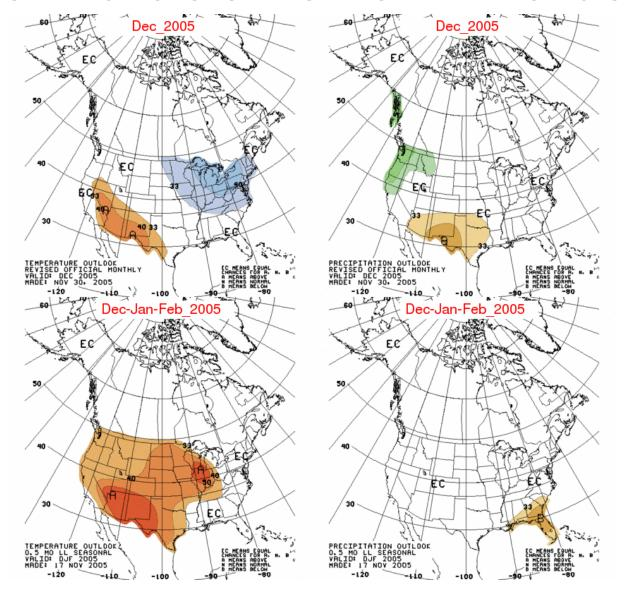
Last update: Tue Dec 6 2005 Initial conditions: 9Nov2005-28Nov2005

CFS monthly SST forecast (K)

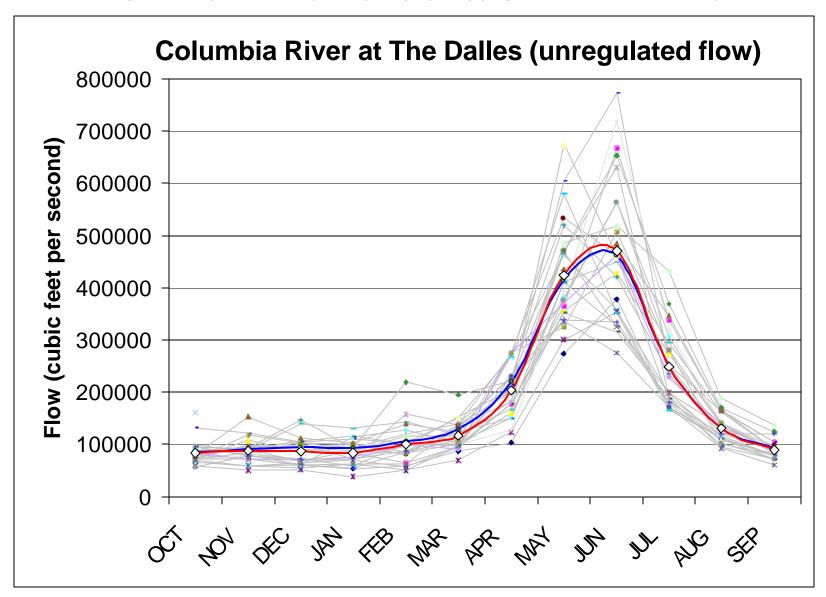


Ensemble average of 40 members from initial conditions of 9Nov2005 to 28Nov2005. Base period for climatology is 1982-2003. Base period for bias correction is 1982-2003. Forecast skill in grey areas is less than 0.3.

NOAA - NCEP'S LONG-RANGE PROBABILITY FORECAST



ENSEMBLE STREAMFLOW FORECAST- COLUMBIA AT THE DALLES



Blue line = long-term average (WY 1929-2005); Red line = Water Year 2006 forecast

Summary: The Forecast



Month:	Temperature (mean monthly):	"Hedge"	Precipitation (% normal):	"Hedge"
November	Near Normal (-1.8 to + 1.8 degF)	-0.8	Below Normal (70 - 90%)	86%
December	Near Normal (-1.8 to + 1.8 degF)	-0.1	Near Normal (90 - 110%)	94%
January	Near Normal (-1.8 to + 1.8 degF)	-0.4	Below Normal (70 - 90%)	86%
February	Near Normal (-1.8 to + 1.8 degF)	-0.6	Near Normal (90 - 110%)	97%
March	Near Normal (-1.8 to + 1.8 degF)	-0.1	Near Normal (90 - 110%)	98%

...but what about snow events?!