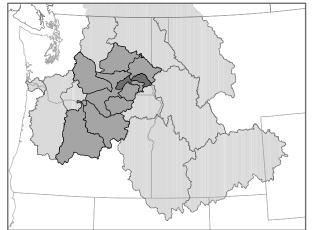
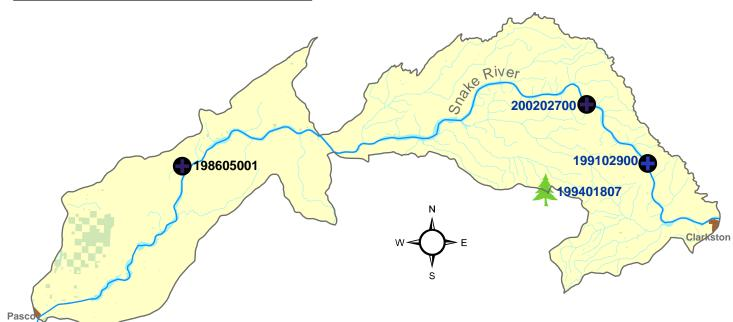

FY 2001-2003 NPCC Recommended and/or BPA Funded Fish & Wildlife Projects



## Columbia Plateau Province Snake Lower Subbasin





Data Layers: Land Ownership (ICBEMP), 100k Hydrography (Streamnet), Urban Areas (State Data), Projects (CBFWA)

Projection: UTM 1983, Zone 11

Produced by: Columbia Basin Fish & Wildlife Authority

Map Date: 5/20/04

